SUMMATIVE ASSESSMENT 1 – JANUARY 2022

SOCIAL STUDIES - VI CLASS

MODEL PAPER

(Max. marks-80) Time: 2-45 minutes

INSTRUCTIONS:

- 1. Question paper contains Part A& B
- 2. Part A answers should be written on the white paper.
- 3. Part B should be enclosed
- 4. No choice in I & II sections
- 5. In Section -III, there is internal choice

PART-A

SECTION –I

Note: 1. Answer all the questions.

2. Each question carries 2 marks

4x2=8 M

- 1. What is a landform?
- 2. What are the components of a map?
- 3. How many planets are there in the Solar system?
- 4. What is a Globe?

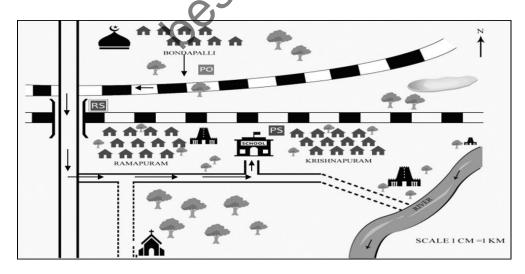
SECTION II

Note: 1. Answer all the questions.

2. Each question carries 4 marks

5X4=20M

- 5. "Physical and climate features determine the economic activities of a region"-Explain
- 6. Observe the given picture and answer the questions.



- A. What is there in the North-westcorner?
- B. What do you mean by 'PO'?

7. Study the following graph and answer the following questions.

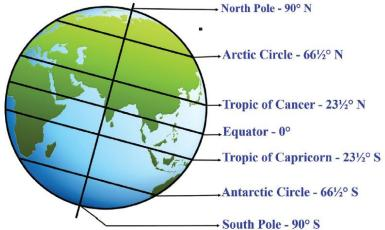


Fig. 2.5 Important Latitudes

- A. Which is the longest latitude among latitudes?
- B. What is the latitudinal value of Arctic circle?
- 8. List out the products of the forests.
- 9. What happens if the Earth does not rotates?

SECTIONUE

Note: 1. Answer all the questions.

4X8=32

- 2. Each question carries 8 marks
- 3. There is internal choice in each question, write any one of them.
- 10. What tools do you use for cutting fruits? What would they be made of?

OF

Why is agriculture a profitable trade in plains? Explain.

11. Explain the need of symbols in preparing maps.

OR

If India has day, it is night in America. What is the reason for this difference.

12. "The Sun is the ultimate source of heat and light for the Solar system".

In ancient times people worshipped the Sun as God. At present also some people are worshipping the Sun. Why they are doing so? Give reasons.

OR

Write about the impact of carona on education.

13. A) Locate the following in the given outline map of Andhra Pradesh

Group A

a. River Godavari b. Amaravathi c. Srikakulam d. Kolleru lake

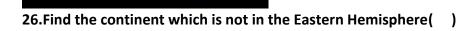
OR

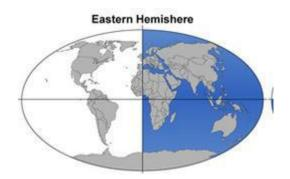
Locate the following in the given outline map of World

Group B

a. Europe b. Pacific Ocean c. Asia d. Arctic Ocean

PART-B	
Note: 1.Each question carries 1 mark.	20x1=20
2. Answer all questions	
14 soils have high content of lime and salts.	()
A) black B) laterite C) saline D) sandy	
15. Plateau: anatapuram:: Plain: ?	()
A) Krishna B) Kadapa C) Chittoor D) Kurnool	
16. The early people covered their bodies with-	()
A. Skins of animals B. cotton and woollen clothes C. leaves D. both skins a	nd leaves.
17. The people who regularly move from place to place are called	()
A. Nomads B. villages C. Caravans D. Eskimos	
18. A compass is used	()
A) To show symbols B) To find the main direction C) To measure distance	D) To find height
19. Physical maps do not show this feature	()
A) Plains B) Oceans C) Deserts D) Rainfall	
20. The longest latitude	()
A) Tropic of Cancer B) Tropic of Capricorn C) Equator D) Arctic circle	
21. Christmas is celebrated in summer in :	()
A) Japan B) Australia C) India D). Pakistan	
22. A globe shows the	()
A) Oceans B) Water and MassesC) The shape of the Earth D) All the above	
23. Our Earth has only one natural satellite that is	()
A) Moon B) Jupitar C) Mars D) Sun	
24. Pole Star indicates the Direction	()
A) North B) South C) East D)West 25. Identify the picture shown below	
25. Identify the picture shown below	()
A) Venus B) Earth C) Mercury D) Galaxy	





A) Asia B) North America	C) Europe	D) Australia		
27. Which continent is comp	letely in weste	ern hemisphere	()
A) Asia B) North America	C) Europe	D) Australia		
28. In which Continent does	India located?	(()
A) Asia B) North America	C) Europe	D) Australia		
29. The earliest people used	to live in	()
A. Huts B. Forests C. Caves	D. Tiled house	s		
Study the table given below	and answer th	e questions		

Crop Season	Started in	crop	Harvested in
Salva(Monsoon Crop)	June/July	Paddy	October, November
Dalva(WinterCrop)	December	Paddy or Pulses	April/May
	1		

20 1. 1. 1. 1. 1				, ,	
30. In which crop season is page				()	
A. In Monsoon season	B.Dalva season	C. In the months	of October and	November	
D. SalvaSeason					
31. Which crop is called Win	iter Crop	,,()	()	
A. In Monsoon season	B.Salva. C. In th	e months of Octo	ber and Novemb	oer D. Dalva	
32. When is Salvaharvested?		70.		()	
A. In Monsoon	B.December-jan	uary C. In the m	onths of October	and Novemb	er
D. March-April		XV			
33. In which crop season on	ly paddyand pulse	es sown		()	
A. In Monsoon season B.Sal	va. C. In the mont	hs of October and	d November D. D	alvaSeason	
V _S	55,500				